BLOXHAM PARISH COUNCIL EMERGENCY PLAN

CONTACT DETAILS

http://www.bloxhamparishcouncil.co.uk/
 email bloxhamparishcouncil@gmail.com

Clerk, Theresa Goss, on 01295 710965

Plan last updated on: 31st January 2024

If you are in immediate danger call 999

Plan approved by Bloxham Parish Council on 5 February 2024

1. INTRODUCTION

The Bloxham Emergency Plan has been created by Bloxham Parish Council and is held by the Clerk and Oxfordshire County Council, in order that in the event of an emergency, there is a clear understanding of the roles and responsibilities of the various support Agencies and a plan to enlist local people to help others in the community – including a list of contacts should residents require help.

The plan is intended to provide a self-help response, during any emergency which may affect the parish community when the normal emergency response by the Emergency Services and Oxfordshire County Council is delayed because of the scope or nature of the emergency.

2. LEVELS OF EMERGENCY

From research it has been established that there are three recognised levels of emergency

<u>ONE</u> – a major catastrophic event that would require large capacity shelters and support. Such incidents would require very large premises (potentially larger than the village hall) to accommodate and manage large numbers of temporary "refugees".

Bloxham need not concern ourselves too much with this category as the Parish Council would be approached as part of this measured co-ordinated scheme initiated by a higher tier authority; namely Oxfordshire County Council.

<u>TWO</u> – a major emergency at Oxfordshire County Council level, or beyond, where the management of the event would be undertaken at County level.

Whilst the Village Halls could be receiving stations for displaced persons, and selected local people involved in support, this need not be of immediate concern to the Parish Council, as support services such as Oxfordshire County Council Service for Families would be contacted prior to ourselves and they would rally around instructing the necessary services to support.

<u>THREE</u> – A local emergency within the Parish of Bloxham which, though inevitably involving the higher levels of Government support (such as sandbags to deal with flooding), needs a high level of local involvement by local people as it is they who are most likely to know who is at risk and/or in need.

Bloxham Parish Plan will concentrate on the THIRD level category.

3. WHAT SORT OF EMERGENCY

Six types of event have been identified which could trigger a local emergency: -

- 1. Flooding, severe storms
- 2. Large scale evacuation due to a major event eg fire or pollution incident
- 3. Heavy snow fall
- 4. Localised utility failure of more than 4 hours

- 5. Major accident on the A361
- 6. National pandemic with the ability to spread rapidly within the community, affecting persons of all ages but particularly of concern to those in 'vulnerable' categories eg with underlying health issues, elderly, from an ethnic minority background.

Whilst all six would inevitably involve the emergency services and/or the major authorities, the knowledge of local people will be vital in mitigating the effects to the local community.

Flooding is perhaps the most likely scenario, however a National pandemic such as COVID 19 has been proven to be a major risk in recent months and may have longer term and ongoing effects eg mutations to the original virus resulting in reduced immunity for all residents, local or National lockdowns affecting the ability of residents to move freely from their homes and/or closing of local amenities.

Plan distribution list

Name	Role	Phone number/email address	Issued on
Theresa Goss	Parish Clerk	01295 710965	
		bloxhamparishcouncil@gmail.com	
Carol MacKay	Resilience Manager	Tel: via On Call Resilience Officer	
	Oxfordshire Public Health	on 07771 878725 (available 24/7) carol.mackay@oxfordshire.gov.uk	
Resilience Team	Decilion Toron	Same as above plus :-	
	Resilience Team	Paul Mann	
	Oxfordshire Public Health	Resilience Officer	
		Tel 07771 387416 Paul.mann@oxfordshire.gov.uk	
		Or via the Resilience On Call Officer :-	
		07771 878725 (available 24/7)	

Plan amendment list

Date of amendment	Date for next revision	Details of changes made	Changed by
14 Nov 2020		Update of contact details National Pandemic added as a risk	John Lloyd
31 st Dec 2020		Update for details of how to monitor Sor Brook water levels in Bloxham	John Lloyd
31 st January 2024	1/12026	Update of plan for currency	John Lloyd

Contents

Local risk assessment
Local skills and resources assessment
Key locations identified with emergency services for use as places of safety11
Emergency contact list14
Sample telephone tree
List of community organisations that may be helpful in identifying vulnerable people or communities in an emergency
Activation triggers17
First steps in an emergency18
Community Emergency Group first meeting agenda19
Actions agreed with emergency responders in the event of an evacuation
Alternative arrangements for staying in contact if usual communications have been disrupted 20
Additional Organisations Emergency Plans
Examples of information on water levels in Sor Brook from Government website22
Sandbags24

Local risk assessment

Risks	Impact on community	What can the Community Emergency Group do to prepare?
Flooding:	Flooding of local streets	Encourage residents to improve home flood defences
	Damage to property	Encourage businesses to create a contingency plan
	 Restrictions on local travel Closure of local services, amenities and 	Work with local emergency responders to see if they can help with distribution of flood warnings and any evacuation and rest centre establishment required
	businesses	 Find out what flood defences exist or are planned in the area
		 Monitor local water level readings using the Environment Agency measuring station within Sor Brook in Bloxham – via link :- https://flood-warning-information.service.gov.uk/warnings
		 Any level above 1.11 metres is likely to create flooding in the village to some degree.
		 See page 20 for examples and instructions for use.
Loss of utilities	Gas	
• Gas	Loss of heating	
ElectricityWater	Potential for build up of gas when supply is reconnected	
	<u>Electricity</u>	
	Disruption of Medical Equipment.	 Availability of power points for generators
	Loss of light	 Ensure residents who qualify are on Western Power's Priority Service
	<u>Water</u>	Register
	Loss of facilities for washing / toilets	
	Loss of drinking water	

Heavy snow fall	Residents experience difficulty in accessing the shops, medical appointments / supplies eg prescriptions	 Establish OCC contacts to ensure Tadmarton Road, Barford Road, Bloxham Grove Road and Milton Road are clear. Identify 4 X 4 drivers willing to help access uncleared side roads. Identify 4 X 4 drivers willing to help transport urgent goods eg prescriptions and/or residents for medical appointments
National Pandemic	 Restrictions on movements for all residents but those deemed "essential workers" reduced medical support except for emergencies financial difficulties if unable to work due to national restrictions reduced community infrastructure eg shops, doctors, dentists, church activities, school closures, leisure activities 	 follow National and local advice to reduce spread to others create local support groups that can be activated to assist the more vulnerable or worst affected

Local skills and resources assessment

Skill/Resource	Who?	Contact details	Location	When might be unavailable?
Trained first aider	Various staff	01295 722788	Bloxham Surgery	Out of surgery hours
		01295 724000	Godswell House	24 hour staff on site
First Responders	Staff at the Dental / Doctors Surgery	01295 721030 (Dentists) 01295 722788 (Doctors)	Godswell Lodge Church Street Bloxham OX15 4ES	After 6.00pm and Weekends
4x4 owner/driver	Tom Smith	Smiths of Bloxham	Milton Road Bloxham	
Chainsaw	Local residents or tree surgeons	Via internet search / local knowledge	Various	
Water/food supplies	Co-Op, Londis (Post Office)	Londis (Post Office) 01295 722735 Co-Op 01295 720476	High Street Bloxham OX15 4LT OX15 4LU	After 11.00 pm at night
	Londis (Garage)	01295 721092	South Newington Road OX15 4QF	At present 24 hour service
JCB plus bucket (Snow clearance)	B. Facon		Painters Farm Tadmarton Road Bloxham	As required on initial contact
Sandbags	Oxon County Council Highways	0345 310 1111	Various depots around County including Deddington Refer to OCC	

Sandbag policy - see P24

Key locations identified with emergency services for use as places of safety

Building	Location	Potential use in an emergency	Contact details of key holder
Jubilee Hall	Barley Close OX15 4NJ	Safe Place. Rest Centre. Kitchen. Showers Isolated space for Mortuary. Parking space Open Space	Angela Morris 07788716506
Warriner School	Banbury Road Bloxham OX15 4LJ	Safe Place. Rest Centre. Kitchen. Showers Isolated space for Mortuary. Open Space Separate halls Parking space Access from the A361	Nichola Gardner Via Reception on 01295 720777 Stuart Holder (Premises Manager) Via Reception on 01295 720777 Kurt Trinder (On site Caretaker) Via Reception on 01295 720777
The Ex Serviceman's Hall	High Street Bloxham OX15 4LU	Safe place. Rest Centre. Kitchen. Toilet Facilities Access from the High Street Located close to shops. No allocated parking	Phillip Davies 07781 730698
St Mary's Church and Parish Rooms	Church Street Bloxham OX15 4ES	Safe space. Kitchen Toilet facilities Limited Parking	Dale Gingrich 01295 720252 dalegingrich@hotmail.com

Building	Location	Potential use in an emergency	Contact details of key holder
		Large Church Space	
Bloxham Primary School	Tadmarton Road OX15 4HP	Shelter. Provision of tables and chairs Hot drinks and meals The Primary School may need additional support if pupils need evacuating to St Mary's Church.	Sarah Marshall (Headteacher) 01295 720224
David Tyrrell Recreation Ground	South Newington Road	Open space for helicopter landing Potential open air storage space.	07770 865608
Bloxham Bowls Club	The Ridgeway, OX15 4NF Vehicle access via Barley Croft.	A Club room, Male, female and disabled toilets, kitchen. A separate building (no heat) with two rooms	Des Jones 07879 486746 01295 720497
Bloxham Mill Business Centre	Barford Road OX15 4FF	Has no emergency plan May be able to help with safe space, parking, office facilities etc.	01295 722800
Bloxham School	Banbury Road OX15 4PE	Has it's own Critical Incident Plan. Would be able where appropriate, to provide support for Bloxham Community in the event of a major incident.	David Ramm (Bursar) Via Reception on 01295 720222.
Ellen Hinde Hall	Chapel Street Bloxham OX15 4NB	Temporary Shelter, but no catering facilities.	Key will be provided Contact Mrs Carmen Guard 01295 720339 e-mail:- david.guard@which.net
Godswell Park Care Home	Church Street Bloxham OX15 4ES	Does have an Emergency Plan. Could make available the Cinema room (seats 100) for	John Wilmott 01295 724000 24 hour staff on site.

Building	Location	Potential use in an emergency	Contact details of key holder
		a dormitory.	
		Has a large restaurant on site.	
		7 acres of land, could land a helicopter.	

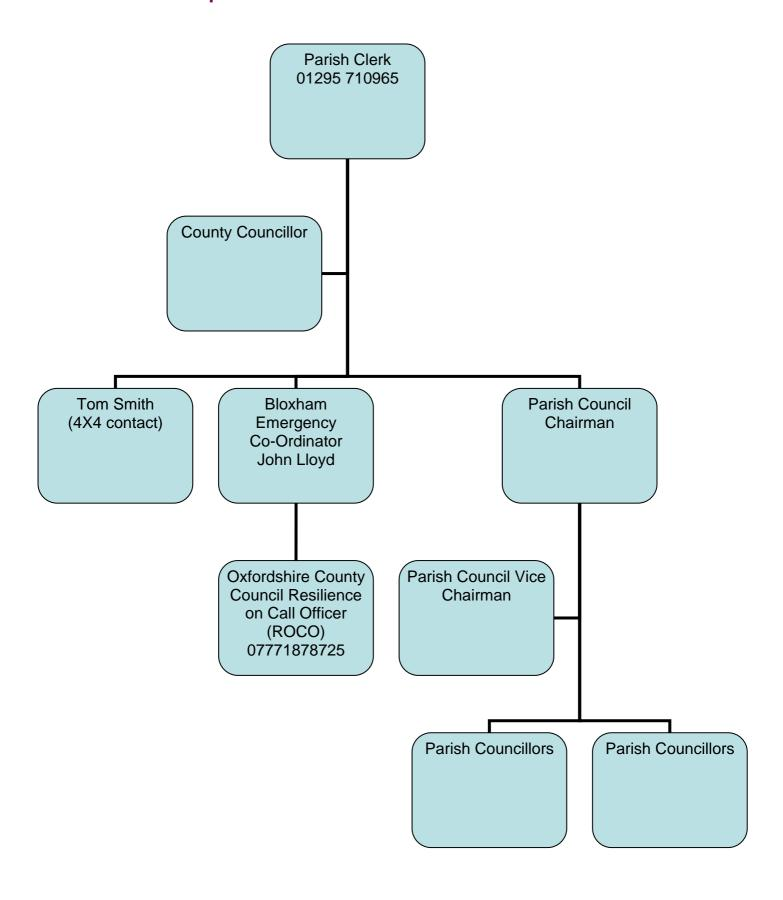
Emergency contact list

	Name: John Lloyd	
	Title: Community Emergency Co-Ordinator	
	07484 613865	
Photo	johnlloyd77@btinternet.com	
	13, Strawberry Hill Bloxham OX15 4NW	
	Name: Theresa Goss	
	Title: Parish Clerk	
Photo	24hr telephone contact: 01295 710965	
	Email: bloxhamparishcouncil@gmail.com	
	Address: 3, Tanners Close	
	Middleton Cheney, OX17 2GD	

NATIONAL GRID GAS, ELECTRICITY AND TELECOMMUNICATIONS

- Gas 0800 111 999
- Electricity 0800 6783 105 or 105
- In the event of a power cut dial 105 for all providers and they will update you
- ENVIRONMENT AGENCY 0800 80 70 60
- Thames Water 0800 316 9800
 - •Oxfordshire County Council Emergency Planning =07771 878725
 - E-mail :- emergencyplanning@oxfordshire.gov.uk

Contact telephone tree



List of community organisations that may be helpful in identifying vulnerable people or communities in an emergency

Organisation	Name and role of contact	Phone number
Godswell Doctors Surgery	Di Waller Practice Manager	01295 722788
Western Power		0800 6783 105 or call 105
Thames Water		0800 316 9800
Gas		0800 111 999
St Mary's Thursday Club	Lynne Johnson	01295 720792
Godswell Park Care Home	Reception	01295 724000
St. Mary's Church	Vicar – Dale Gingrich Church Wardens : – Barbara Walklate Jan Ogilvy	01295 720252 dalegingrich@hotmail.com 01295 780273 01295 720054

Activation triggers

- 1. When we get a flood warning
- 2. When a resident rings the Parish Clerk
- 3. When heavy snow is forecast
- 4. When Oxfordshire County Council contact Parish Clerk/Emergency Coordinator regarding a local emergency.
- 5. Utility Companies contact Parish Clerk with details of an ongoing or forecast event likely to affect supplies.
- 6. National Pandemic guidelines and rules via HM Government

First steps in an emergency

	Instructions	Complete
1	Call 999 (unless already alerted)	
2	Ensure you and others in immediate vicinity are in no immediate danger	
3	Contact the Parish Clerk and the Emergency Co-Ordinator	
4	Emergency Co-Ordinator to contact Oxfordshire Resilience Team / liaise with Emergency Services if required	
5	Parish Clerk to contact Parish Council Chairman and County Councillor	
6	Parish Council Chairman to contact Parish Vice Chairman and arrange contacting all Parish Councillors.	
7	Call a local Co-ordinating meeting if required	
8		
9		
10		

Community Emergency Group first meeting agenda

Date:
Time:
Location:
Attendees:

1. What is the current situation?

Location of the emergency. Is it near:

- A school?
- A vulnerable area?
- A main access route?

Type of emergency:

- Is there a threat to life?
- · Has electricity, gas or water services been affected?

Are there any vulnerable people involved?

- Elderly
- Families with children
- · Physically or mentally handicapped

What resources do we need?

- Food?
- Off-road vehicles?
- · Blankets?
- Shelter?
- Specialist equipment eg chainsaws, JCB, sandbags etc
- 2. Establishing contact with the Emergency Services
- 3. How can we support the Emergency Services?
- 4. What actions can safely be taken?
- 5. Who is going to take the lead for each of the agreed actions?
- 6. Any other issues?

Actions agreed with emergency responders in the event of an evacuation

- 1. Help Police / Local Authority with door knocking
- 2. Inform Emergency Services who might need extra help to leave their home / work

Alternative arrangements for staying in contact if usual communications have been disrupted

Communication Type	Name of contact	Location
Mobile Phones	All	
Old style "Plug in" phones in Emergency Store	Via Parish Clerk 01295 710965	

ADDITIONAL ORGANISATIONS THAT HAVE EMERGENCY PLANS IN PLACE

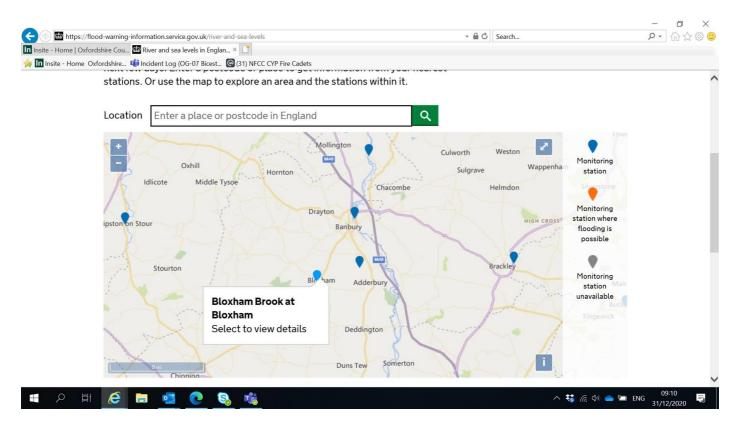
ORGANISATION		CONTACT
WARRINER SCHOOL	 The Warriner have an Emergency Plan It is not at present lodged with Oxfordshire County Council Emergency Planning Department. 	Nichola Gardner 01295 720777
BLOXHAM PRIMARY SCHOOL	 Bloxham Primary School have an Emergency Plan. It is not lodged with Oxfordshire County Council Emergency Planning Department. Part of their plan includes relocation to St Mary's Church. Additional help would be welcome. 	Sarah Marshall (Headteacher) 01295 720224
BLOXHAM SCHOOL		01295 720222 (Main switchboard) 01295 724341 (Headmasters Office) 01295 720222 (Bursars Office)
GODSWELL PARK CARE HOME		01295 724000

Examples of information available on water levels in Sor Brook within Bloxham and likelihood of flooding

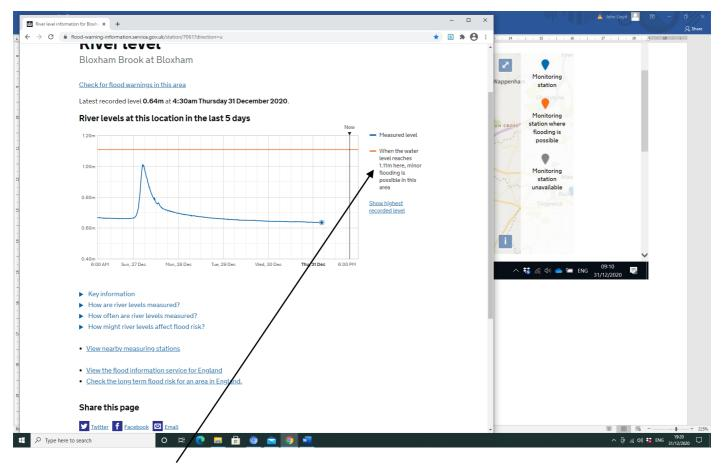
From Government website :- https://flood-warning-information.service.gov.uk/warnings

Scroll down to: "View the latest river and sea levels near you"

Enter your postcode eg "OX15 xxx"



Click on the blue icon for Bloxham to show the following information :-



Note – When level reaches 1.11 metres, flooding is likely within Bloxham.

Sandbags

In the past, Bloxham has benefitted from a supply of sandbags being strategically placed throughout the village eg on Tadmarton Road, for residents to collect and use to protect their properties when there was a risk of flooding.

However, Oxfordshire County Council's (OCC) current policy is that they don't 'pre-supply' sandbags, as they are generally readily available from local builders merchants etc, and it is considered that there should be an element of self-help, particularly for those residents in areas known to be prone to flooding.

There is no legal obligation for Local Authorities to supply sandbags, however OCC will supply them occasionally when a property or properties are in immediate risk of flooding <u>directly from</u> <u>the carriageway</u>. Historically the Environment Agency (EA) did supply some sandbags when fluvial flooding was occurring, but this ended after the floods in 2013/14.

The following link provides quite a lot of information regarding responsibilities, protecting properties and what to do during the various stages of flooding.

https://www.oxfordshirefloodtoolkit.com/